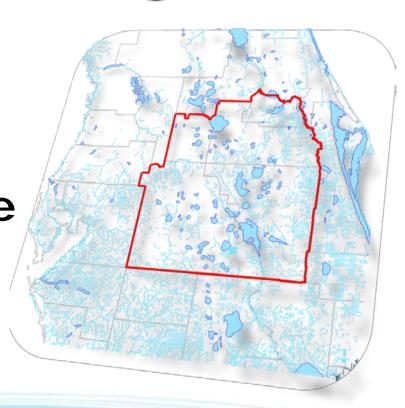
# Surface Water Sub-Team Project Evaluation Progress

**Steering Committee** 

Joanne Chamberlain, P.E.

Sub Team Leader

November 14, 2014



# Surface Water Sub-team Project Evaluations

| Project ID | County                       | CFWI Sub-Regions  | Project Name                                 | Est. Finished Water<br>Generated<br>(AADF mgd) |
|------------|------------------------------|-------------------|--|--|
| 126        | Orange                       | SJRWMD/<br>SFWMD  | St. Johns River/TCR                          | 54   |
| 129        | Osceola                      | SFWMD             | Kissimmee River Basin AWS<br>Project         | 0 - 25   |
| 135        | Seminole                     | SJRWMD            | St. Johns River Near SR 46                   | 40   |
| 138        | Seminole                     | SJRWMD            | St. Johns River Near Yankee<br>Lake PHASE II | 40   |
| 144        | Okeechobee /<br>Indian River | SFWMD /<br>SJRWMD | C-25 Groveland Reservoir & STA               | 122 *  |
| 150        | Polk,<br>Hillsborough        | SWFWMD            | Joint Tampa Bay Water /<br>Polk County AWS   | 10   |

126. St Johns River/Taylor Creek Reservoir Project

Potable AWS – 54 mgd

**Purpose**: Regional AWS project withdrawing surface water from the Taylor Creek Reservoir and the St. Johns River to meet 2035 demands.

## **Cost Estimates:**

❖ Total capital: \$703.1 M

❖ Annual O&M: \$15.4 M / yr

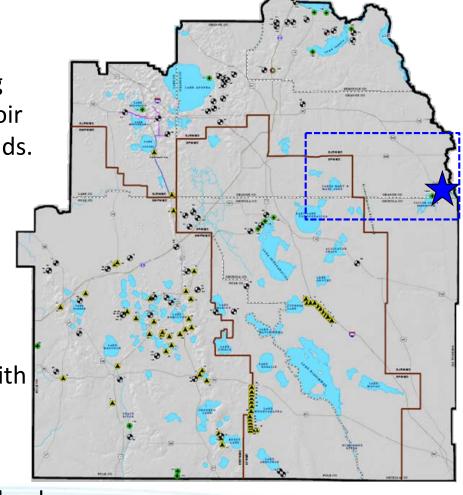
❖ Total annual costs: \$51 M / yr

❖ Unit production: \$3.04 / 1,000 gals

Water Resource Constraints: Compliance with existing or future adopted MFLs

Partners & Governance: City of Cocoa, East

Central Florida Services, Orange County, Orlando Utilities Commission, and the Tohopekaliga Water Authority. Governance agreement in progress



135. St. Johns River Near State Road 46 Project

Potable and Reuse Augmentation AWS - 40 mgd

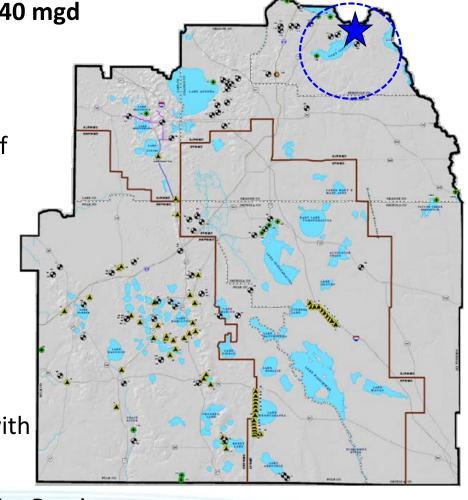
**Purpose**: Managed withdrawal of surface water from the St. Johns River for potable consumption and potential augmentation of reclaimed water systems to meet 2035 demands.

### **Cost Estimates:**

- ❖ Total capital: \$584.3 M
- ❖ Annual O&M: \$18.6 M / yr
- ❖ Total annualized costs: \$48.9 M / yr
- Unit production: \$4.68 / 1,000 gals

Water Resource Constraints: Compliance with existing or future adopted MFLs

**Partners & Governance**: On hold since 2011 – Previous partners would included Altamonte Springs, Casselberry, Maitland, Orange County, Oviedo, Sanford and Winter Springs.



138.a St. Johns River Near Yankee Lake Project

Potable AWS - 40 mgd

**Purpose**: Managed withdrawal of surface water from the St. Johns River to meet 2035 public water supply demands. The project will produce potable water for various entities within the CFWI region.

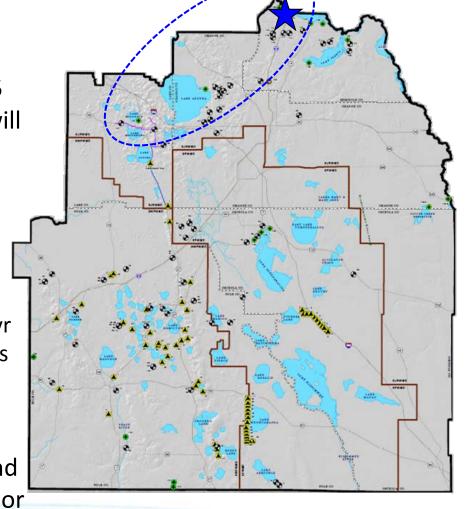
### **Cost Estimates:**

- ❖ Total capital: \$536.6 \$565.8 M
- ♣ Annual O&M: \$18.2 \$18.3 M / yr
- ❖ Total annualized costs: \$46.3 \$47.8 M / yr
- ❖ Unit production: \$3.96 \$4.01 / 1,000 gals

Water Resource Constraints: Compliance with existing or future adopted MFLs

**Partners & Governance**: Project partners and agreements would need to be developed. For

planning purposes potential partners were identified by comparing potable water demands from the RWSP to various permittee's groundwater allocations.



138.b St. Johns River Near Yankee Lake Project

Potable AWS & potential Groundwater Recharge - 40 mgd

Purpose: Managed withdrawal of surface water from the St. Johns River to meet 2035 public water supply demands. The project will produce ~27.6 mgd of potable water for various entities within the CFWI region and ~12.4 mgd of finished water for groundwater recharge near Wekiwa Springs

#### **Cost Estimates:**

- Total capital: \$501.5 M
- ❖ Annual O&M: \$19.7 M / yr
- ❖ Total annualized costs: \$46.1 M / yr
- Unit production: \$4.09 / 1000 gals

Water Resource Constraints: Compliance with existing or future adopted MFLs

**Partners & Governance**: Project partners and agreements would need to be developed. For planning purposes potential partners were identified by comparing potable water demands from the RWSP to various permittee's groundwater allocations and estimated springs recharge.

# 144. C-25 Grove Land Reservoir & STA Project

Water Storage / River Augmentation - 122.4 mgd

Purpose: Project is expected to provide a variety of benefits to water utilities, landowners and government, some of which include surface water augmentation, groundwater recharge, and nutrient reduction.

**Cost Estimates:** not from CE Tool

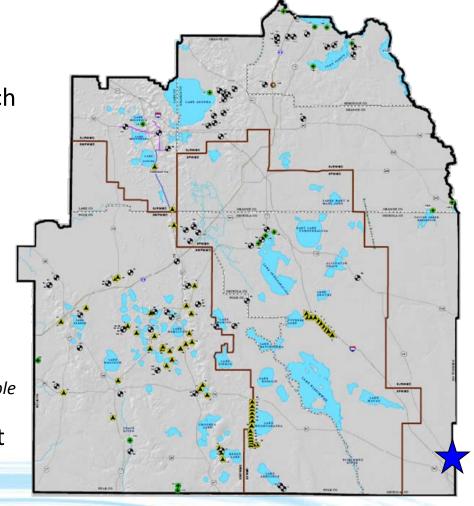
Total capital: \$435.4 M

❖ Annual O&M: \$2.7 M / yr

❖ Total annualized costs: \$21.2 M / yr

Unit production: \$0.48 / 1,000 gals
Does not include transmission or treatment to potable

Water Resource Constraints: Need to meet nutrient criteria for discharges in to SJR



Partners & Governance: Project partners and agreements would need to be developed.

150. Joint Tampa Bay Water / Polk County Project

Potable Augmentation AWS - 10 mgd

Purpose: Interconnect to supply 10 mgd of potable AWS for utilities within Polk County from Tampa Bay Water for 2035 and beyond (at potentially two locations). Further work needed to develop the financial, technical, regulatory, and environmental feasibility of a potential project(s) that can be identified as having a joint benefit.

**Cost Estimates**: CE tool estimate in progress

Water Resource Constraints: Under

evaluation

